

# **Tier One Silver Defines Porphyry Copper Targets at Curibaya**

Vancouver, Canada – January 30, 2022 – Tier One Silver Inc. (TSXV: TSLV, OTCQB: TSLVF) ("Tier One" or the "Company") is pleased to announce that recent geophysical survey results, combined with existing exploration data sets, have led to the identification of two porphyry copper targets underlying the silver-gold epithermal mineralization defined on surface at its Curibaya project in southern Peru. Tier One Silver completed a 42.7-line kilometre (km) Controlled-Source-Audio-Frequency Magnetotelluric (CSAMT) geophysical survey over the central portion of the Curibaya project in late 2022 (Figure 1). These new data sets were integrated into the exploration model, building on previous geophysical, geochemical and geological data sets, to generate targets for the Company's next drill program at the project. The drilling, which is anticipated to begin in Q2, will comprise of approximately 5,000 metres (m) to follow-up on the high-grade silver-gold epithermal mineralization defined at surface and target the two main conductive features that may relate to a porphyry system.

## **Highlights:**

- CSAMT identifies two sub-vertical, low resistivity anomalies (400 m x 400 m and 600 m x 500 m) that are interpreted to be associated with a large-scale hydrothermal alteration system
- Anomalies correlate with areas of multiphase alteration systems, including:
  - Advanced argillic alteration
  - Skarn and hornfels
  - Sericite phengite muscovite
- Anomalies correlate with elevated bismuth, tellurium, selenium and copper values in rock samples
- Absolute dating of alteration mineral in anomalies yielded a Paleocene age of 55Ma, which is a similar age to the regional porphyry copper giant deposits, Toquepala (57Ma), Cuajone (52Ma) and Quellaveco (55 Ma)

## A Message from Christian Rios, SVP, Exploration:

"We believe the targets we've identified could be associated with a porphyry copper system at depth, particularly considering the absolute dating results, which indicate the mineralization to be from the Paleocene era. This provides further evidence that we are in the correct regional environment as the similar Paleocene-aged giant porphyry copper deposits nearby. We look forward to testing these strong targets in our next drill campaign."

### **CSAMT Results:**

A CSAMT geophysical survey was completed in October 2022 to augment previously completed geophysical, geochemical and geological surveys. CSAMT is used as an exploration tool to identify deeply rooted resistive and conductive features that may correlate to feeder and breccia structures, and/or zones of silicification and clay alteration, possibly related to porphyry copper targets (Figure 2). An inversion of the Curibaya CSAMT data outlines two main conductive features that are 400 m by 400 m and 600 m by 500 m, respectively, and show significant depth extent over 700 m (Figure 3). Pseudo sections for lines L5800 and L6200 clearly illustrate sub-vertical conductive features (Figure 4).

Both the high conductivity and low resistivity features are sub-vertical and located under important alteration features such as an advanced argillic lithocap, a skarn and hornfels area and a white mica alteration area. Additionally, these conductive anomalies are geochemically anomalous in bismuth, tellurium, selenium and copper. The hydrothermal alteration present in the upper part of the system and the geophysical features are consistent with buried porphyry systems.

### Strategy for H1 2023:

The synthesis and interpretation of these targets is ongoing and includes re-logging core and continued integration with other geophysical and geochemical datasets. The Company expects to have defined drill targets in the coming weeks. Upon completion of target definition, a drill program will be finalized to test for both the possible porphyry source (drilling to a depth of 500m - 800m) and the epithermal silver – gold structures (between 150m - 250m) on the property. The exploration field program is expected to start in Q2 2023.

### TIERONE Curibaya – CSAMT Geophysical Survey **LOCATION OF LINES** 17000 16600 New DIA 2022 16000 17600 17400 Cambaya II 15800. 17200 Corridor 16400 16200 15400 15200 LEGEND Døme Complex 15000 - CSAMT lines L4800. ■ New DIA 2022 Elevation (m) L4600. Cambaya Corridor 1750 2700 Curibaya Tipal Corridor Sambalay Corridor Madre Corridor Sama 500 m Corridor

Figure 1: Illustrates a general location map of the CSAMT lines for the survey that was conducted in October 2022.

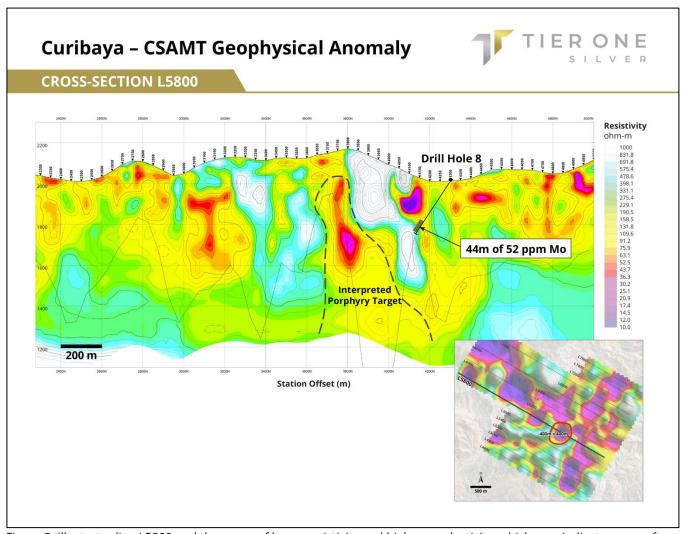


Figure 2: Illustrates line L5800 and the zones of lower resistivity and higher conductivity, which may indicate zones of intense hydrothermal alteration that could be associated with a porphyry copper system. In addition, drill hole 8 is illustrated, which encountered 44 m of 52 ppm of molybdenum at a depth of approximately 270 m, which is another indication of a potential porphyry copper system.

# Curibaya - Conductive Targets



## **INVERSION OF THE CSAMT DATA**

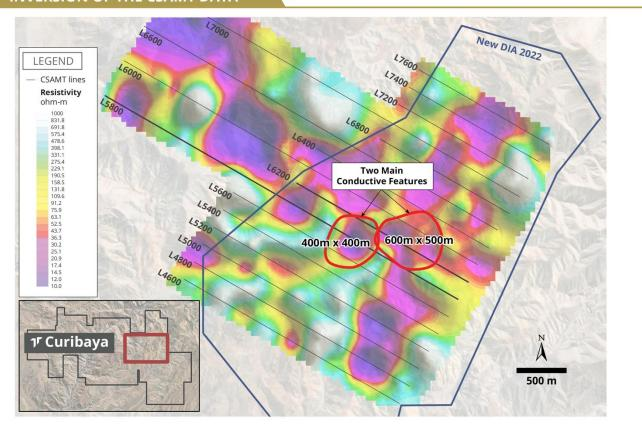


Figure 3: An inversion of the CSAMT data outlines two main conductive features. Tier One Silver plans to test these porphyry copper targets in its next drill program. The CSAMT survey tested to a depth of 500 m.

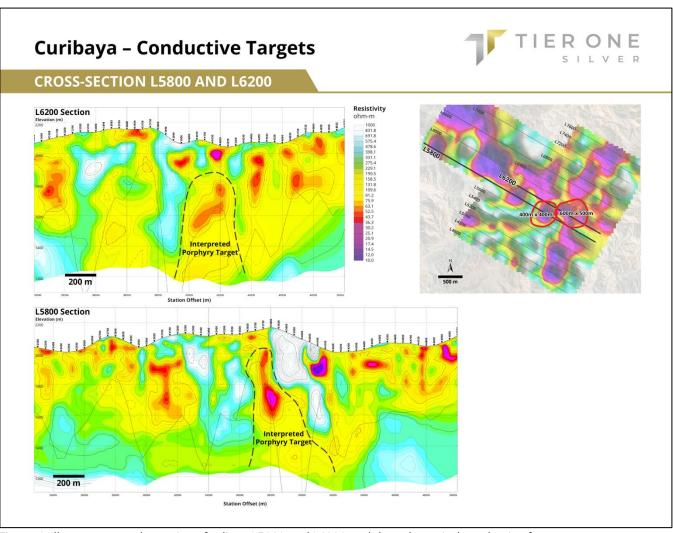


Figure 4: Illustrates pseudo-sections for lines L5800 and L6200 and the sub-vertical conductive features.

The Company is also announcing that Michael Henrichsen is retiring as Chief Geologist of Tier One Silver to focus his efforts as Chief Geological Officer of Torq Resources. Tier One has been transitioning toward this restructuring since the appointment of Christian Rios as SVP of Exploration, who will be leading exploration operations at the Company going forward. Mr. Henrichsen will still be available to Tier One as a consultant, as needed.

Christian Rios (SVP of Exploration), P.Geo, is the Qualified Person who has reviewed and assumes responsibility for the technical contents of this press release.

ON BEHALF OF THE BOARD OF DIRECTORS OF TIER ONE SILVER INC.

Peter Dembicki
President, CEO and Director

For further information on Tier One Silver Inc., please contact Natasha Frakes, VP, Communications, at (778) 729-0600 or info@tieronesilver.com

#### **About Tier One**

Tier One Silver is an exploration company focused on creating value for shareholders and stakeholders through the discovery of world-class silver, gold and base metal deposits in Peru. The Company's management and technical teams have a strong track record in raising capital, discovery and monetization of exploration success. The Company's exploration assets in Peru include: Hurricane, Coastal Batholith, Corisur and the flagship project, Curibaya. For more information, visit <a href="https://www.tieronesilver.com">www.tieronesilver.com</a>.

### **CSAMT Parameters**

The CSAMT survey was carried out by Quantec Geoscience Perú S.A.C., a company based in Vancouver with divisions operating in South America, including Peru. Data points were collected on grid lines-oriented NW-SE using 50 m station spacings, covering an area of approximately 4.5 km x 3.5 km. Overall, data quality is considered well above average and no stations were affected by external factors.

Results were compiled into sections, grid maps and a 3D Voxel model. Occam or Marquardt 1D Inversions are first used to invert the data to produce a smooth-layer 1-D resistivity/depth curve for each station. To avoid the effects of the near-field, some frequencies were removed.

Readings are statistically averaged based upon adjacent points to produce an associated value for each cell. Quantec Geoscience Perú S.A.C. provides high confidence in readings to a depth of at least 700 m.

### Forward Looking Information and General Cautionary Language

This news release contains forward-looking statements and forward-looking information within the meaning of Canadian securities legislation (collectively, "forward-looking statements") that relate to the Company's current expectations and views of future events which are not historical facts and may be forward-looking statements and may involve estimates, assumptions and uncertainties which could cause actual results or outcomes to differ materially from those expressed in such forward-looking statements. No assurance can be given that these expectations will prove to be correct and such forward-looking statements included in this news release should not be heavily relied upon. These statements speak only as of the date of this news release. In particular, and without limitation, this news release contains forward-looking statements with respect to exploration plans.

Readers should refer to the risks discussed in the Company's Annual Information Form and Management's Discussion & Analysis for the year ended December 31, 2021, and subsequent continuous disclosure filings with the Canadian Securities Administrators available at www.sedar.com.

Neither the TSX Venture Exchange nor its Regulation Services Provider (as that term is defined in the policies of the TSX Venture Exchange) accepts responsibility for the adequacy or accuracy of this release.